

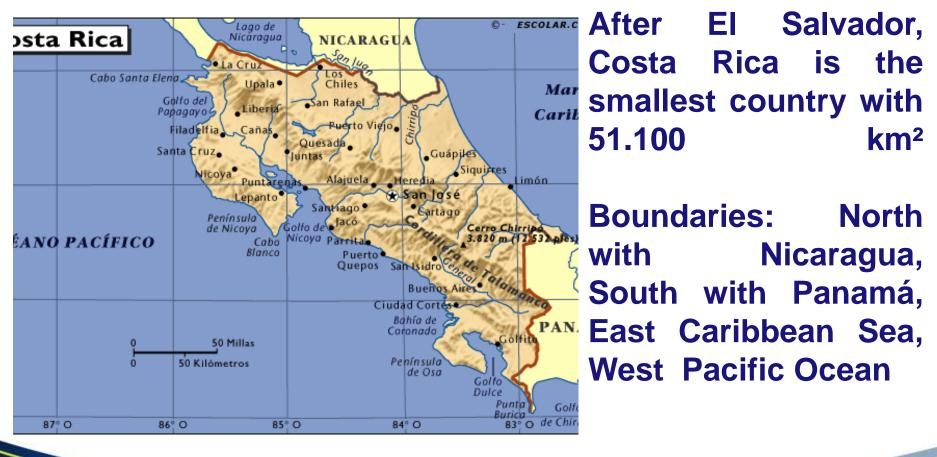
Changes & Challenges for Marine Conservation in Costa Rica

And... So It begins











Real Map of Costa Rica

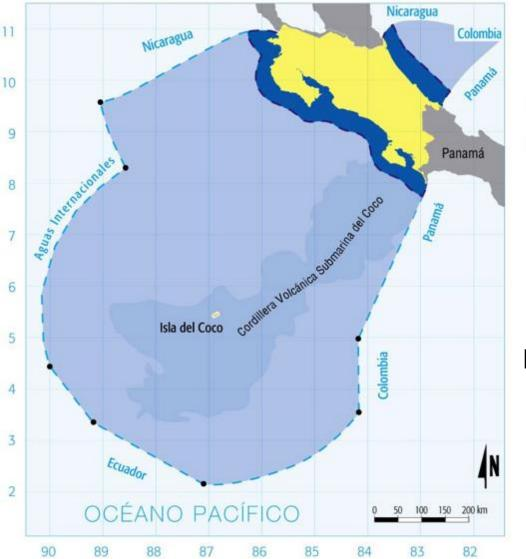
MAR

PATRIMONIAL

MAR

Territorio Marino

total: 589 682 km²



Largest Country in Central America: 640,000 Km2

Bordering Countries: Nicaragua Panamamá Colombia, Ecuador & the High Seas

Last Year: We changed The School Maps






Our Vision of the Sea:

A Cultural Idiosyncracy A Highlander-Perspective

The Sea: Pests & Pirates





We gave away the Sea to:



About 300 foreign tuna boats

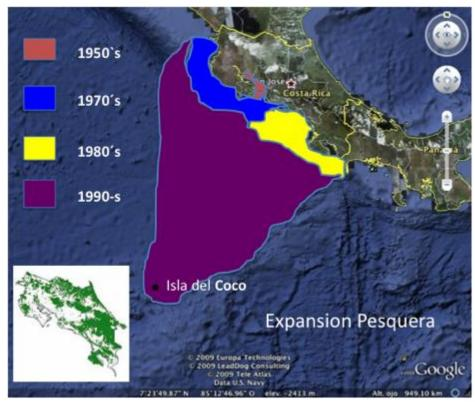
About 600 artesanal boats





Fishing Activities

- •Started in 1950s (The Shrimp-Cocktail Era)
- •Expansion of Shrimp-Trawling Fleet with maximum in the 1980s
- •Long-lining allowing fishing in deeper waters.
- •Tuna fleet restricted at 30 nm offshore is 100% foreign.
- International Trade fueled the expansion. Even Today





MARVIVA Free Hand for Destructive Uses



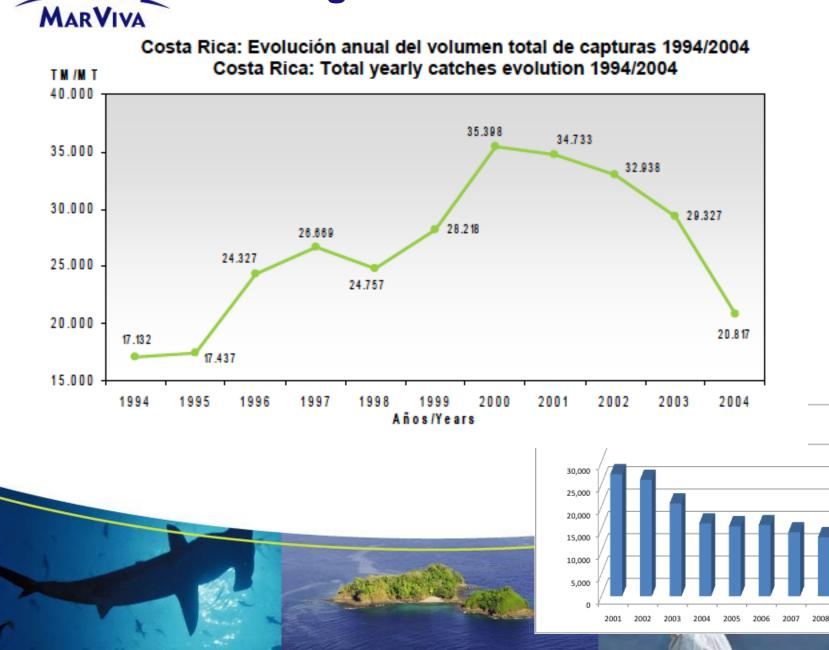




More Recently



Landings National Fleet



Total Nac



Disregard for Water Quality Issues



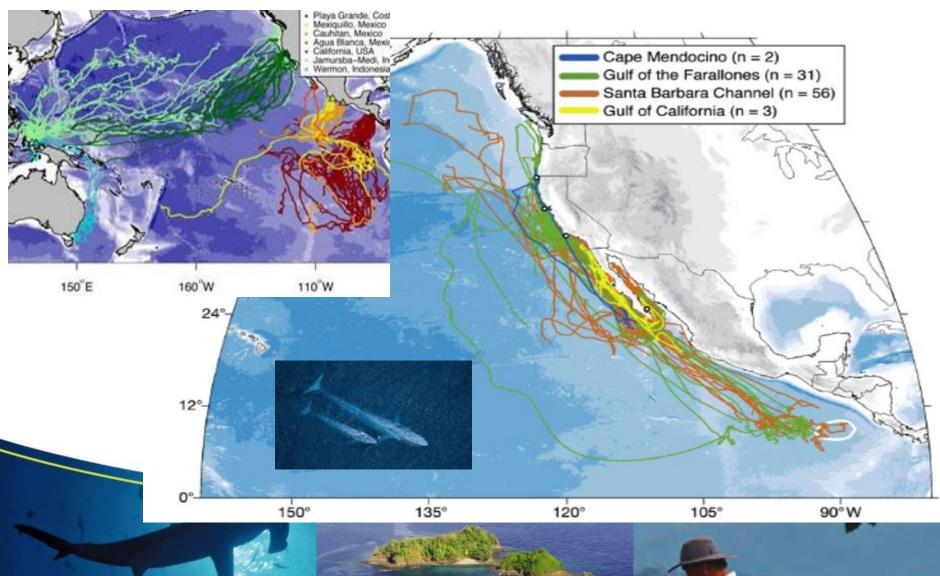




Biological Richness Commercial Opportunities

Connectivity with other regions









Communication Campaigns







Le invita a la presentación y cine foro:

THE END OF THE LINE Un mundo sin Peces

Dirección: Rupert Murray Narración: Miguel Bosé

El primer documental sobre el efecto devastador de la sobrepesca mundial. Explora la inminente extinción del atún rojo y las profundas implicaciones de un futuro mundo sin peces.

Fecha: miércoles 27 de abril de 2011 Lugar: Cine Magaly Hora: 6:30 p.m. Entrada gratuita.

Fundación MarViva... por una pesca responsable

www.mundosinpeces.morvivablog.com

Espacio para 500 personas, por favor confirme su asistencia antes del 25 de abril a: unmundasinpeces@marviva.net o al teléfono 2290-3647.

23.





Media Coverage





MARVIVA An Informed Societety: a conservation ally







ÁREAS MARINAS PROTEGIDAS Y ÁREAS MARINAS DE PESCA RESPONSABLE DEL PACÍFICO DE COSTA RICA

Las áreas marinas protegidas son espacios del mar reservados para fines variados entre ellos conservación marina, norseación nutriero y es algunos casos el aprocedamiento sostenidos de sus recursos. Su marejo esta a casgo del Sistema Nacional de Areas de Conservación (SMAC).

Las áreas marinas de pesca responsable son sitos donde au utilizan antes de pesca poco destructivas, para que las sepecies conecidaes puedan recuperante y manterene para serepre. Su manejo está a cargo de traitius haconal de Pesca y Acaustana (MCCPRSCA).

La idea final de ambes espacios es mantener los océanos salutables, para el disfute de las personas y el mejoramiente de la calidad ambiental y de vida

Para más información, consulte: http://www.aneosmannasprotegidas.com/ http://www.marunva.net/







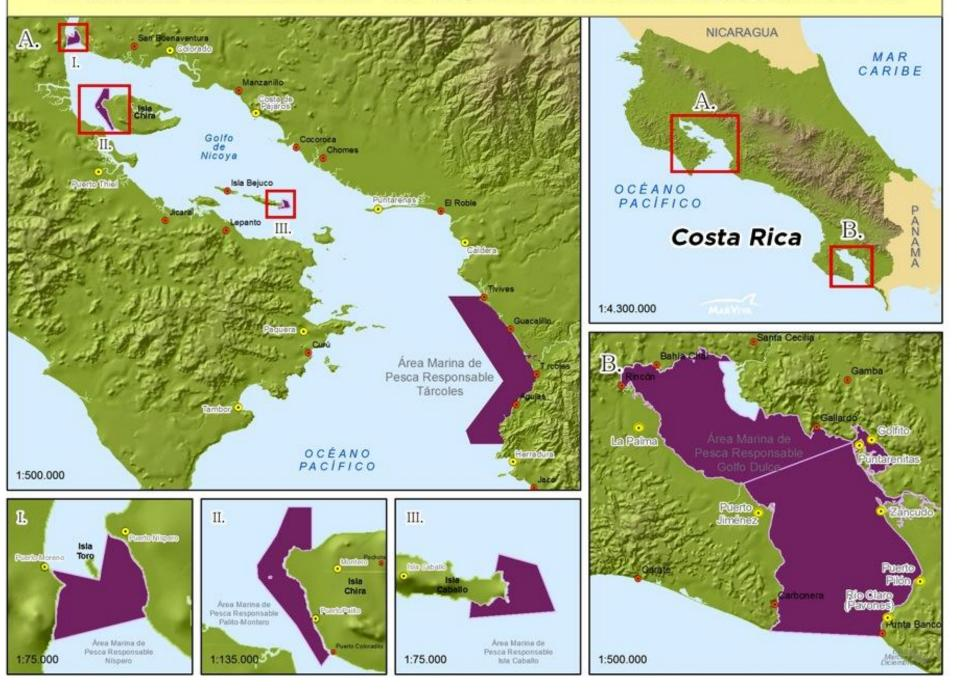
Property Transmond & Manager - Cross Ress (201)4975 Desery Outstander CR1MP7.





work in the same

COSTA RICA: Áreas Marinas de Pesca Responsable establecidas a Diciembre del 2012





Market Ready to Pay for Good Management








Sustainable Markets:





 Process to Re-structure Fisheries Agency

 Legal Suit at Supreme Court to stop shrimp Trawling



Una Guía de Conceptos y Pasos Metodológicos Ordenamiento Espacial Marino

Methodological Guide for MSP Processes

- How is the Area?
- How we want the area to be?
- How we reach the desired Scenario?
- How we are sure we are getting there?

"The Need to Decide is Bigger than Our Capacity to Understand"



MSP: A Highly Participatory Process





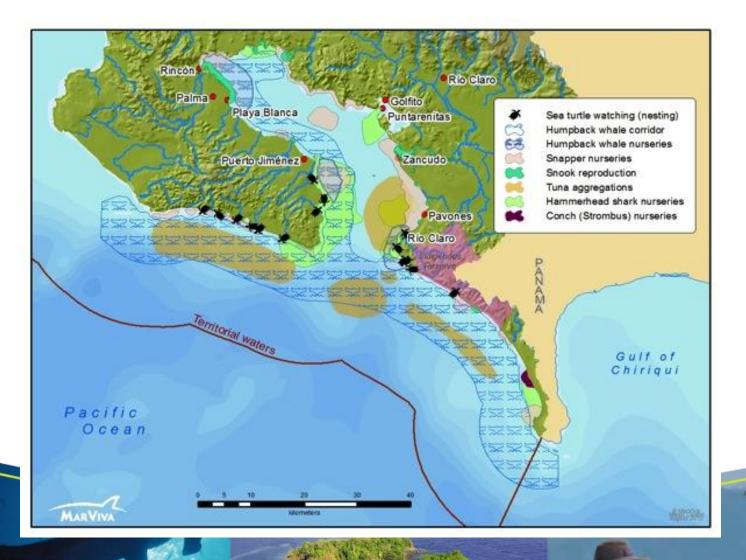
Users & Experts Working Together





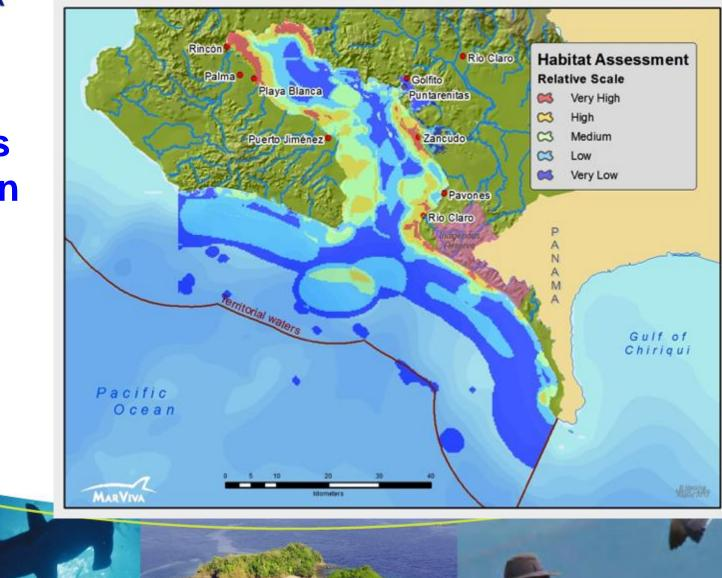


Critical Habitats Identification



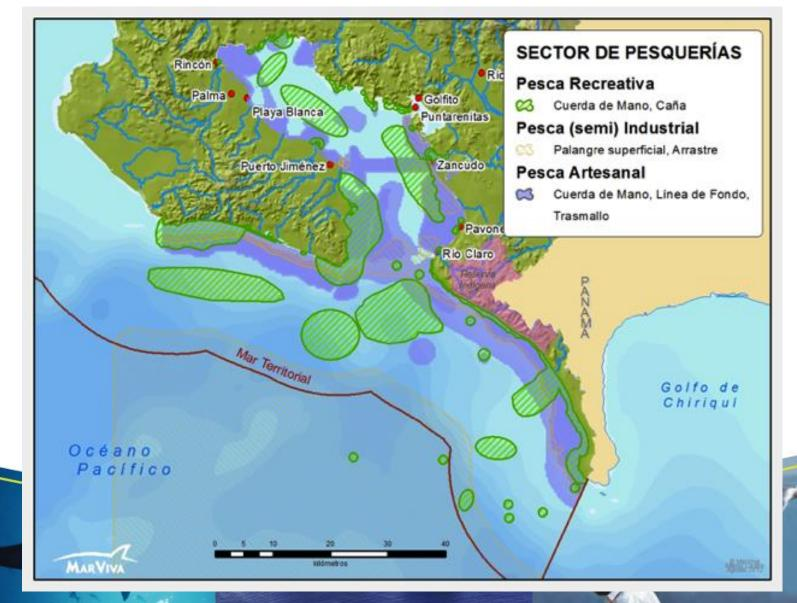


Habitats Valuation



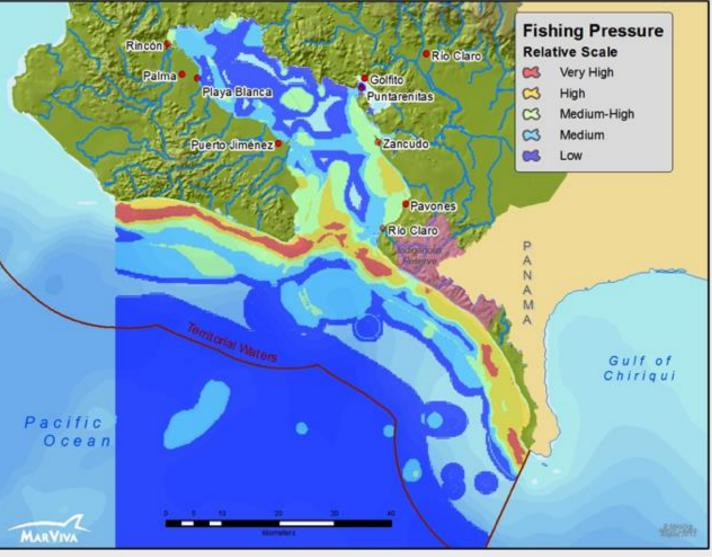


Uses Areas





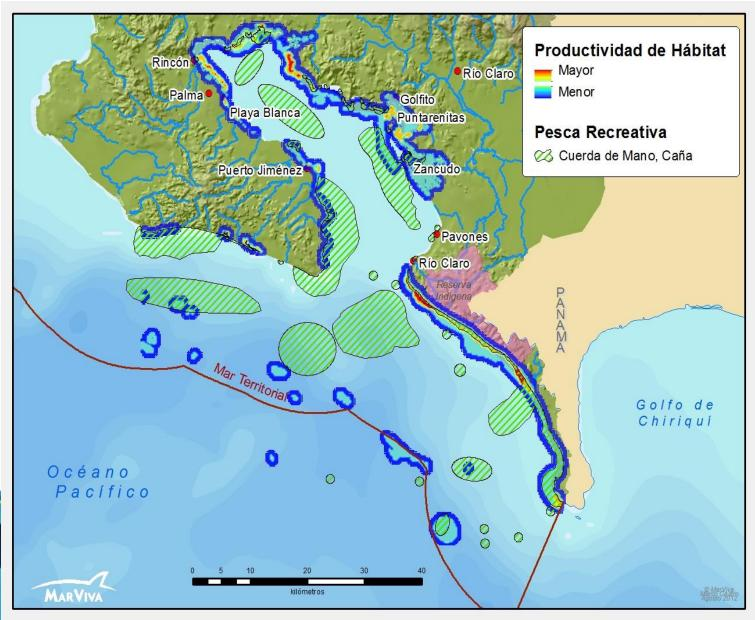
Use Valuation



23.

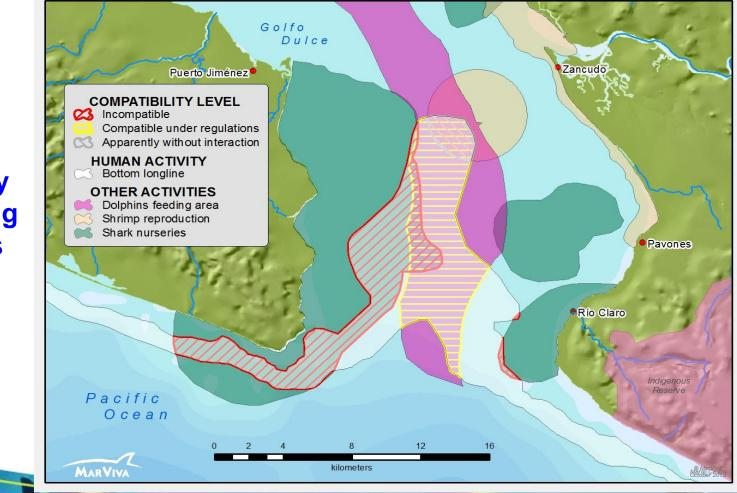
MARVIVA Como se encuentra el Área de análisis?

Overlap Between Habitats and Uses





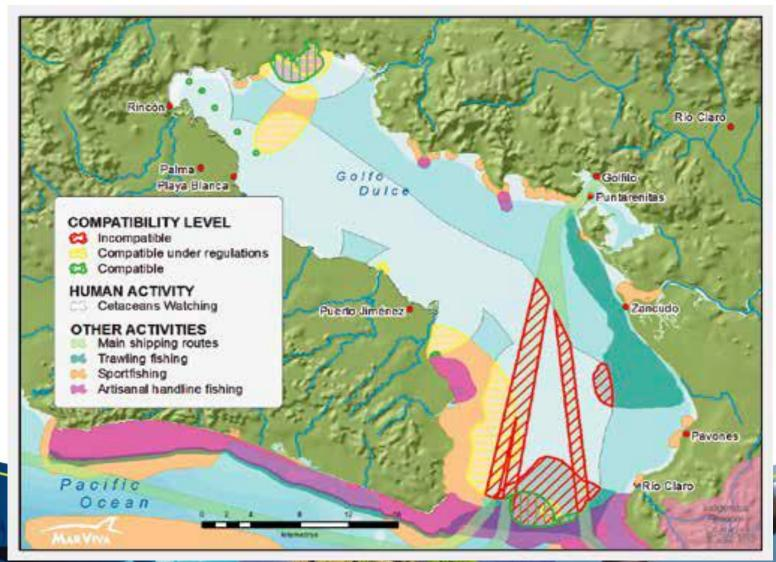
Compatibility Uses-Habitat



Compatibility bottom-fishing and habitats

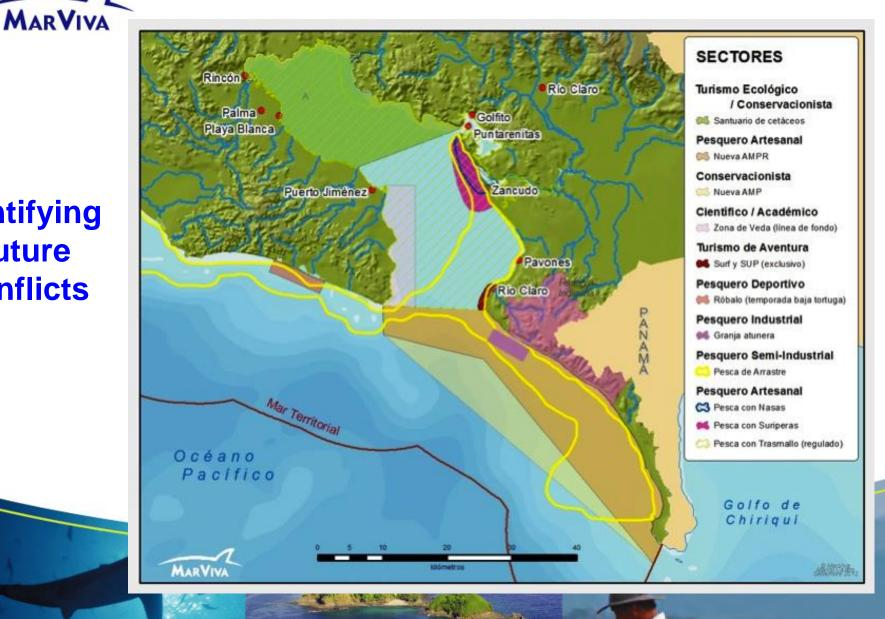


Compatibility Use-Use



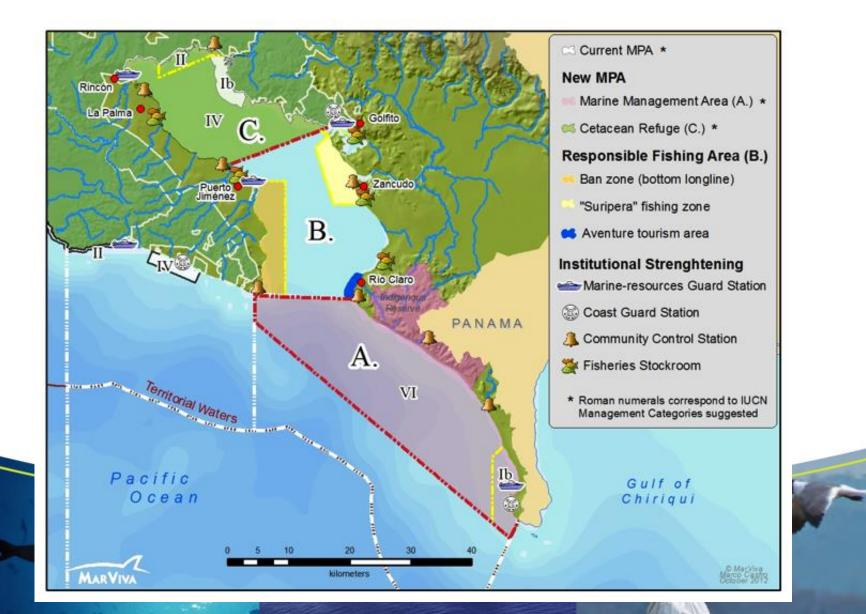
Construcción de mapas de aspiraciones

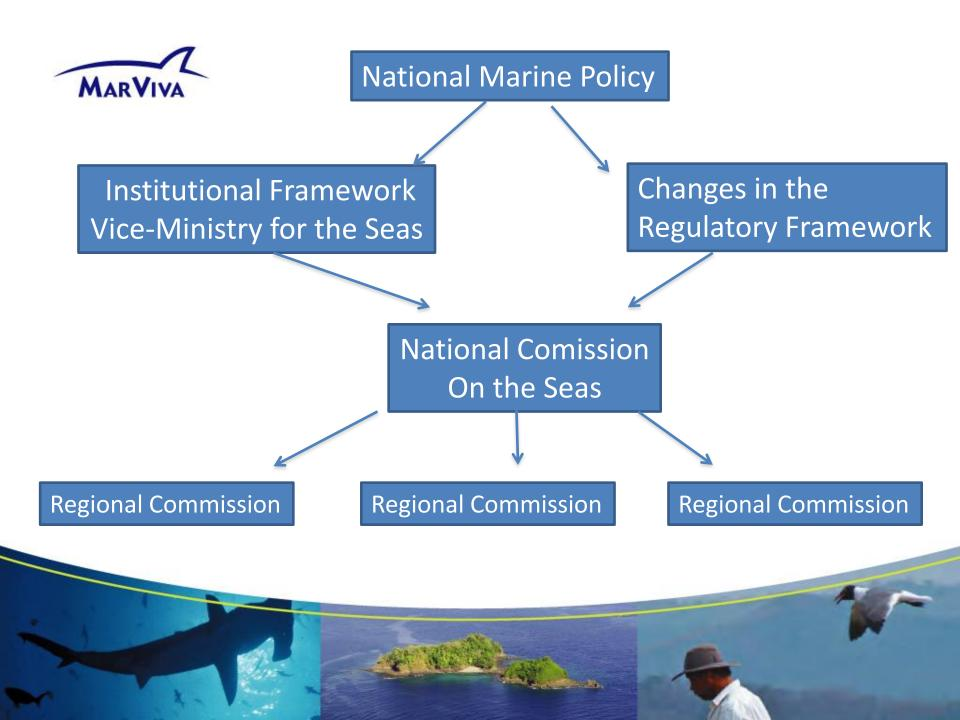
Identifying **Future Conflicts**





Scenario Construction





A Decade in Retrospective



MPA System (Incipient)

• MSP Processes (Starting)

- Stronger Regulatory & Institutional Framework
- More Information and Awareness on Marine Conservation Importance



A Decade in Retrospective



Sucess Factors

Alliances: The strength of publicprivate alliances

Participation: Working with the stakeholders.



A Decade in Retrospective

Market Forces Working on Responsibe Commerce

MARVIVA

Media Strong Presence in the Media-Involving the Public







Consolidate -MPAs and MSP Processes -Changes in the Regulatory & Institutional Framework -Marine Governance -Market Processes



